EMERGENCY PREPAREDNESS



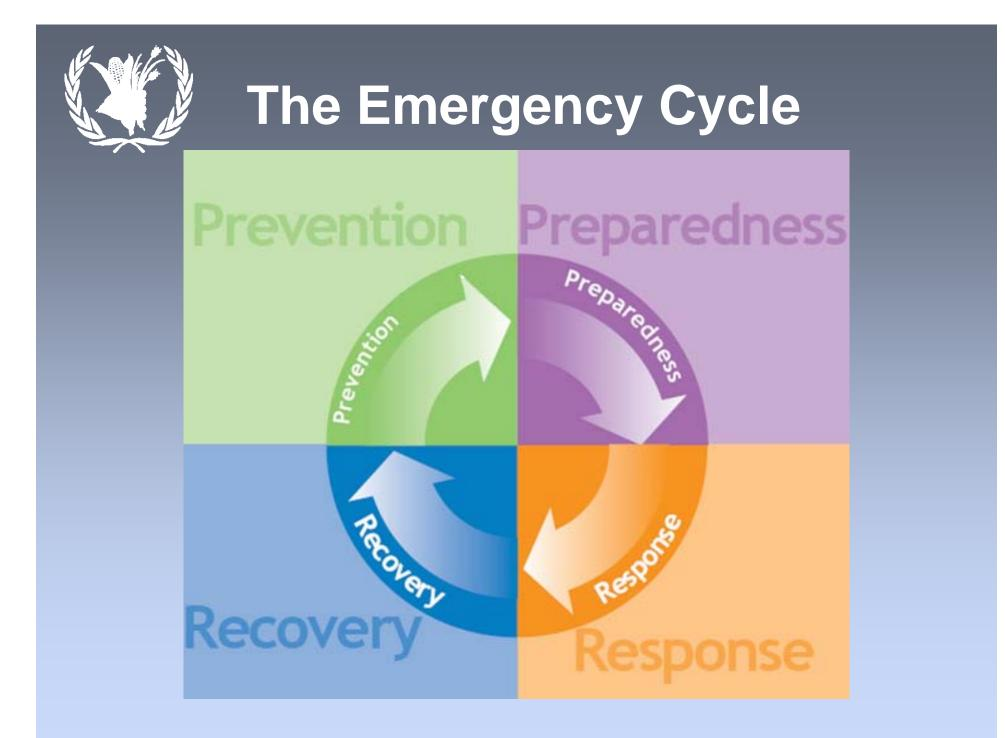


Preparedness

Anticipating Events

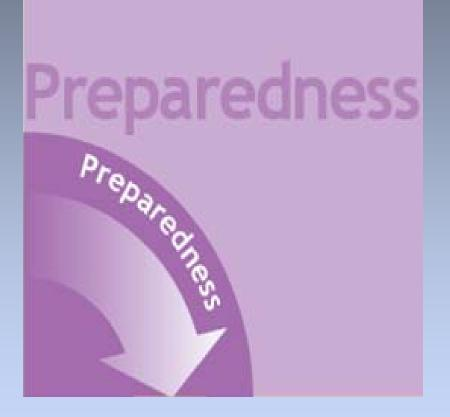


Saving Time





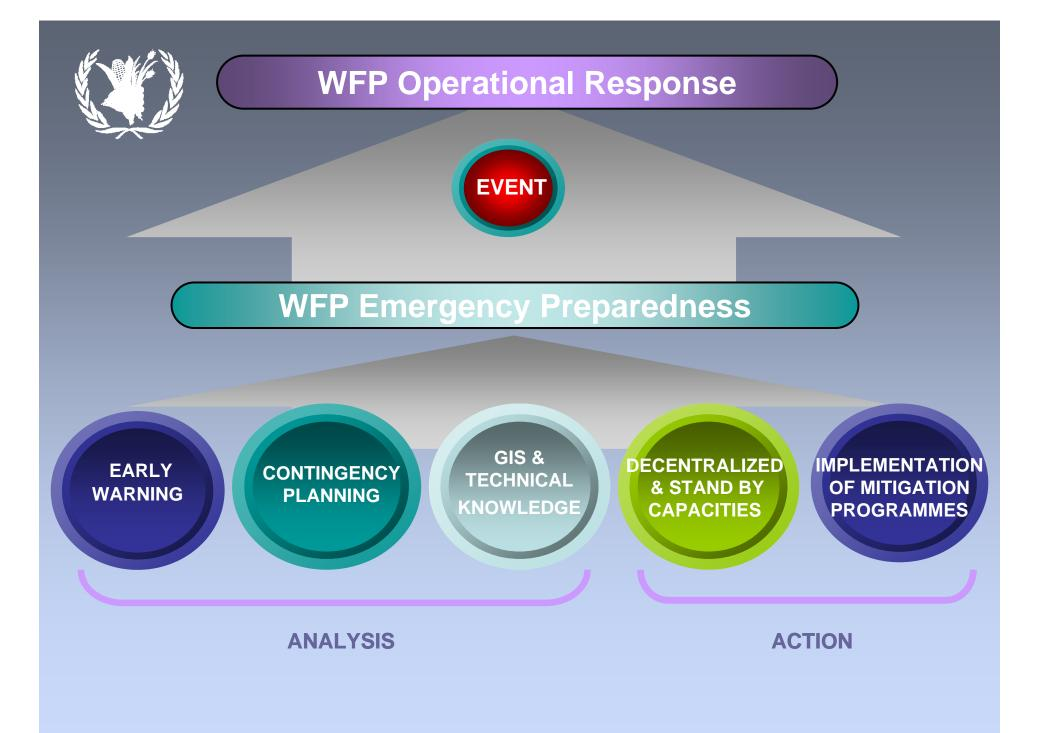
The Emergency Cycle

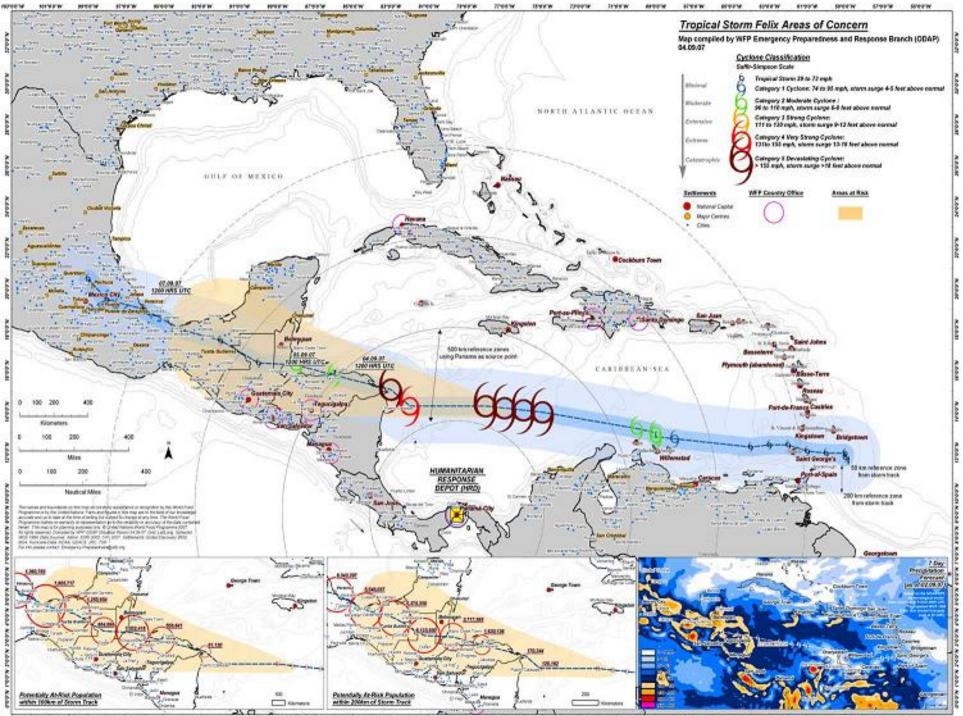


Actions Arrangements Procedures


> To Anticipate Events

For a Rapid, Effective & Appropriate Response





879978 TALK. 100101010 101102-001 10.00.14 1177.0 800014 10'11 W 8100% 12111-14 10'0'0'W 11777 10001 19450 100010 1175.0 1200.4 100014 1000 61777 407618196 8100% SPECIN 0777 50°C 0 TW



MOZAMBIQUE ZAMBEZI FLOOD MONITORING MUTURARA ANALISYS



Gate source beformation

Source for Note's Res Level 2 (VERPC) datasets was the United States Retional Imagery and Mapping Agency (11,000,000 – Accuracy +5,400 to).

Papersynic: Information is tasked on the Geographical Names DataBase, containing efficient standards names approved by the United States Board on Secondario: Names and industation by the National Designation Relations' Agency, Name Information is avoidable at the Probability and Derivers link at name rigs and. The National Designation Designment Agency name, Intelle-ant seal are provided by 10 United Disters Code Sector (S44).

Second Administrative Level Boundaries Disbasit: Copyright 6 United Nations 2000-2005. The source map has been provided by UMESCO (1997) through UMEP SERD and modified by UM (2000). All ignors servive

Landout server RASA Landout Program. 2004. Landout ETRIN scene, Grito GaeCover, URSE, Social Fails, 12/05/2008. Source for this obtained was the Gibbal Land Cover Facility. www.iamoconer.prg

Voter todes extractor and Vector data spotting performed using the following images appared through the International District "Space and blags Deasters" with the support of UNCSTAT and IRESPONDENT. Redenant February 12, 2007 Redenant March 25, 2005

Formoust February 11, 2007 Depresent WPD - 2007, dominantics from trage 5.4. Formoust February 15, 2007 Depresent WPD - 2007, dominantics foot image 5.4.

Produced to THACA in collaboration with Ward Food Pregnamme (February 21, 2007)

wi





World Food Programme

700 1.400 2,800 4,200

à.

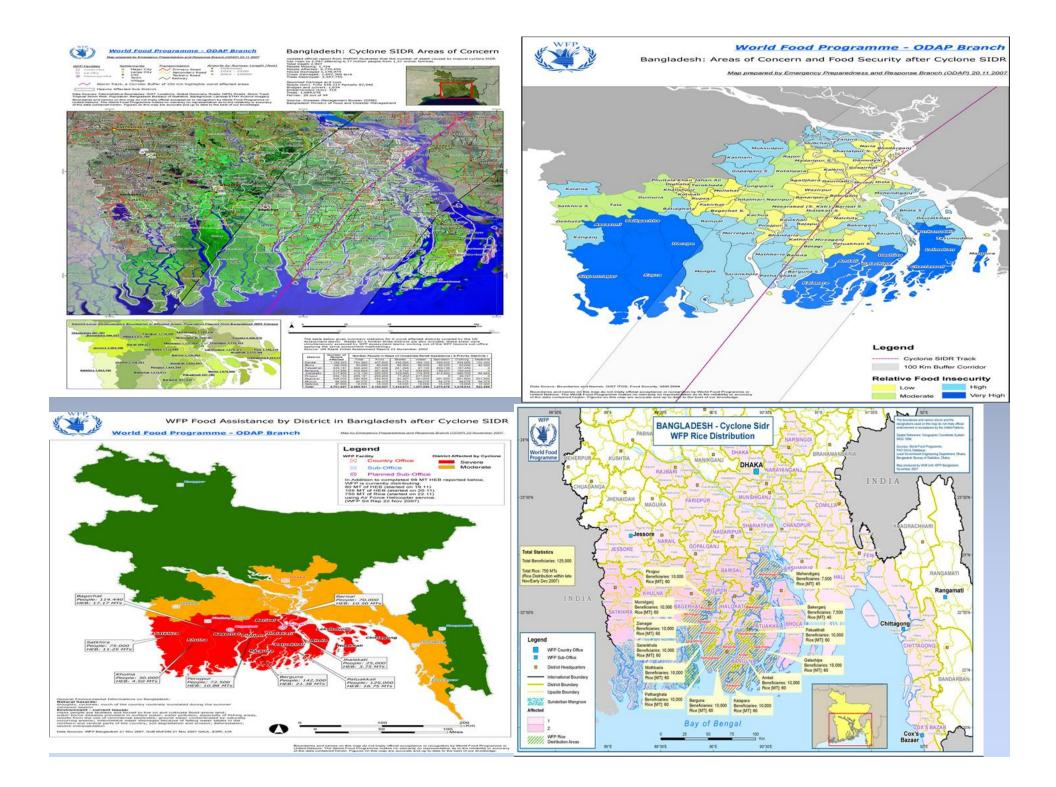
FRAMES: FORMOSAT PANCHROMATIC COMPARISON (2m - approx 1:6,000 map scale)

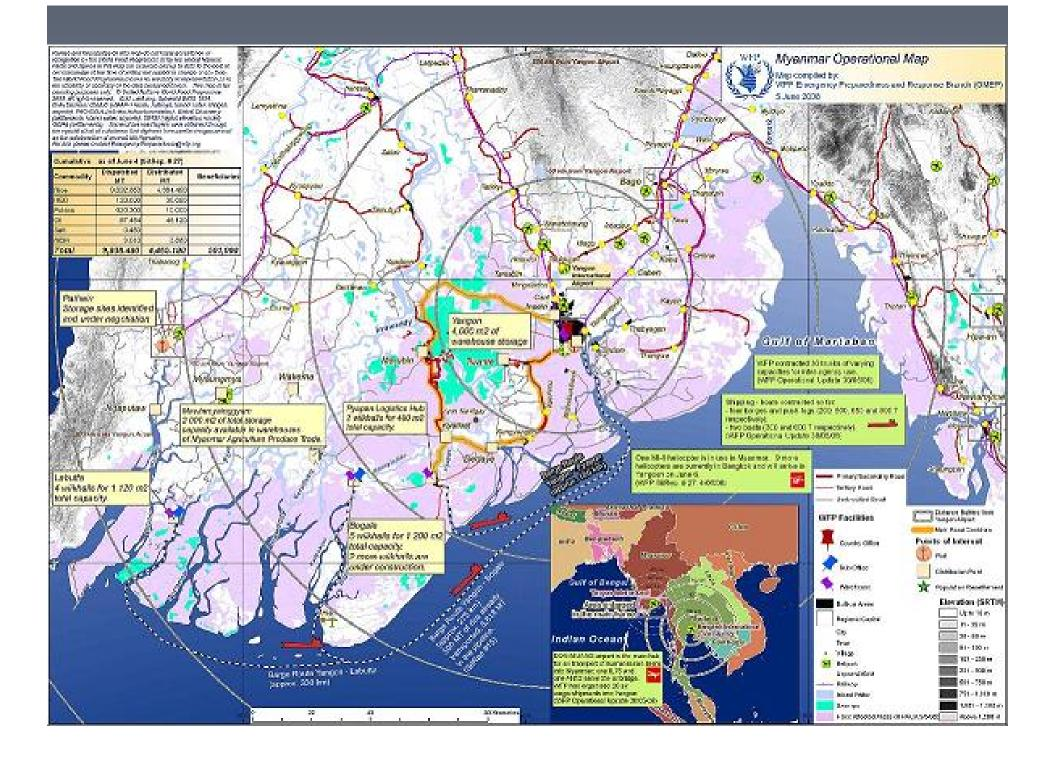
5.600 Meters

Print dimensions at 1:22,000 ISO A0











WFP Operational Response

Rapid Deployment

Staff Food Equipment

Emergency Funding

IRA CERF Advance Funding

Emergency Coordination

Task Forces/Sitroom EP Web Crisis pages Clusters Flash Appeals